
## Cyclist's Guide to San Juan Island



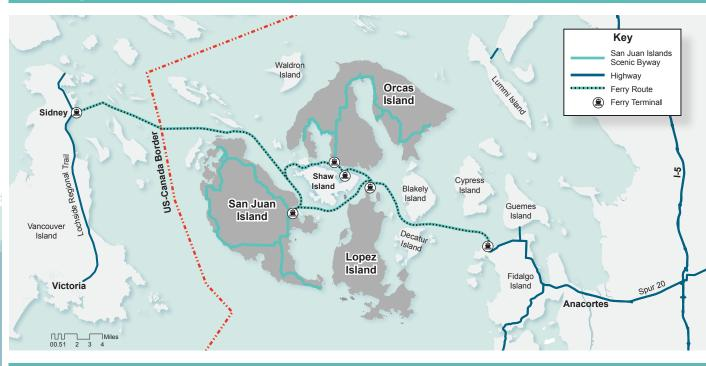


# San Juan County Public Works

This map is derived from San Juan County's Geographic Information System (GIS). It is intended for reference only and is not guaranteed to survey accuracy. The information represented on this map is subject to change without notice.

To provide comments for future updates, please send an email to pubwks@sanjuanco.com

## **Getting There**



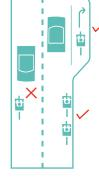
## Bike Smart!

- Use Your Lights
  - Street lighting is scarce outside of village centers.
- Be Visible

Wear bright colors and reflective gear.

- Leave No Trace
  - Enjoy the natural beauty of the islands responsibly.
- Respect Private Property

Private roads are not shown on the maps. Be mindful of signs and respect private property.



## Follow Lane Markings

Do not go straight in a turn lane.

## Do Not Pass On The Right

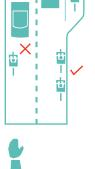
The vehicle may merge or turn right in front of you.

Ride With Traffic

#### Ride Single-File

This is the safest option. Cyclists may ride side-by-side, but not more than two abreast (RCW 46.67.700).

Use Hand Signals






#### San Juan Island

San Juan Island is about 55 square miles with a population of 6,894. Friday Harbor is the commercial center of San Juan Island and is the largest town in the county. Roche Harbor, Beaverton Valley, and Bailer Hill Road are the main arterials that lead to the west side of the island. Bailer Hill Road has no shoulder and a few steep hills, while Beaverton Valley and Roche Harbor Roads have higher traffic but a larger shoulder. English Camp and American Camp are the only national parklands in the county and are popular visitor destinations.

#### Key



#### Mileage

