Cyclist's Guide to **Lopez Island**

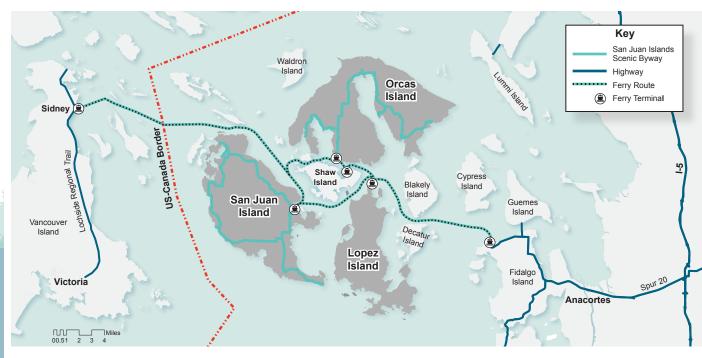




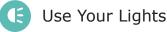
This map is derived from San Juan County's Geographic Information System (GIS). It is intended for reference only and is not guaranteed to survey accuracy. The information represented on this map is subject to change without notice.

To provide comments for future updates, please send an email to pubwks@sanjuanco.com

Getting There



Bike Smart!



Street lighting is scarce outside of village centers.

Be Visible

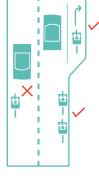
Wear bright colors and reflective gear.

Leave No Trace

Enjoy the natural beauty of the islands responsibly.

Respect Private Property

Private roads are not shown on the maps. Be mindful of signs and respect private property.



Follow Lane Markings

Do not go straight in a turn lane.

Do Not Pass On The Right

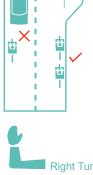
The vehicle may merge or turn right in front of you.

Ride With Traffic

Ride Single-File

This is the safest option. Cyclists may ride side-by-side, but not more than two abreast (RCW 46.67.700).

Use Hand Signals






Lopez Island

Lopez Island is roughly 30 square miles with a population of 2,350. It is relatively flat compared to other islands in San Juan County, making it a popular destination for cyclists. The highly anticipated Tour de Lopez event occurs in April of every year (visit http://www.lopezisland.com for more details). Center and Mud Bay Roads run along the North-South spine of the island, with relatively high traffic and minimal shoulder space. During spring and summer the commercial hub of Lopez Village is typically bustling with activity. Wintertime is quieter, with reduced business hours. There are no public off-leash areas on the island.

Key



^{*}Access may be seasonal.

Mileage

